OC Parks Trails Pilot Program 2021 Data Analysis Highlights

Dr. Christopher A. Monz

Noah Creany M.S., PhD Candidate



1) Overview of Trails Pilot Program

2) 2021 Survey Results

3) Behavioral & Ecological Monitoring

Presentation Outline

Some perspectives....

Work with the "trails we have"

Managers prescribe trail management—we assist with the evaluation

Adaptive Management Learn By Doing

Field research designs often have unexpected variability



Trails Pilot Program

Management:

- Use Restrictions
- Direction Designation

Goals

- Safety
- Reduce Conflict
- Evaluate Effectiveness of Trail Management

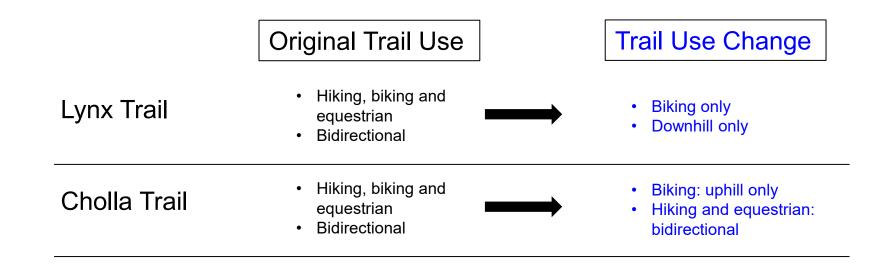
Study Design:

- Pre/Post
- Control/Treatment

TRAIL USE CHANGES — SANTIAGO OAKS

Original Trail Use Trail Use Change · Hiking, biking and Hiking and Pony Trail equestrian only equestrian Bidirectional Bidirectional Hiking, biking and Hiking, biking and Yucca Ridge Trail equestrian equestrian Bidirectional Downhill only Hiking, biking and Biking only Chutes Ridgeline Trail equestrian Downhill only Bidirectional · Hiking, biking and Hiking and equestrian only equestrian Peralta Hills Trail Bidirectional Bidirectional · Hiking, biking and Hiking, biking and Cactus Canyon Trail equestrian equestrian Downhill only Bidirectional

TRAIL USE CHANGES — ALISO AND WOOD CANYONS



TRAIL USE CHANGES — LAGUNA COAST

Original Trail Use

Trail Use Change

Laguna Ridge Trail

Hiking, biking and equestrian



- Biking only
- Downhill only

Old Emerald Trail

- · Hiking and biking
- Bidirectional

Bidirectional



- Biking: downhill only
- Hiking: bidirectional

Pilot Program Visitor Evaluations

6 Statements:

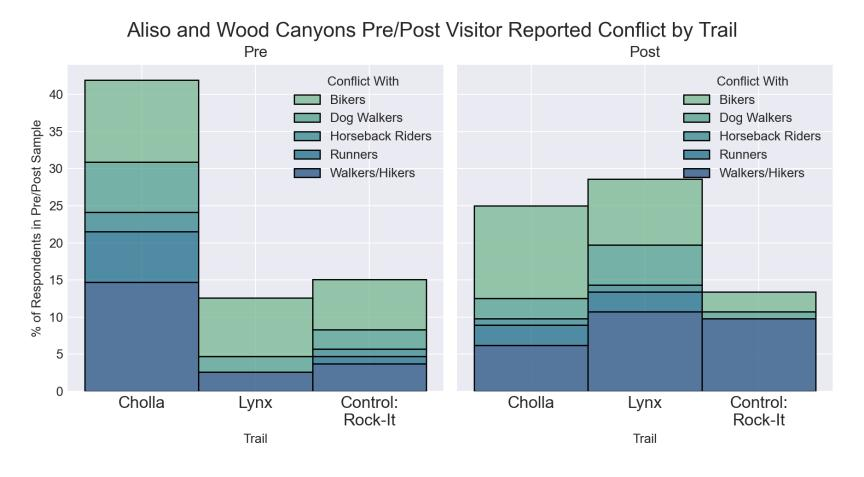
- Activity Type Restrictions
 - "Restricting activity types on some trails creates safer conditions for everyone"
 - "Restricting activity types on some trails reduces conflict"
- Direction Designation
 - "Designating the direction of trails use creates safer conditions for everyone"
 - "Designating the direction of trails use reduces conflict"
- Visitor Experience
 - "Overall, the new trail regulations have increased the quality of my experience"
 - "Overall, the new trail regulations create a better experience for all visitors"

Pilot Program Agreement

Pilot Program Visitor Evaluations

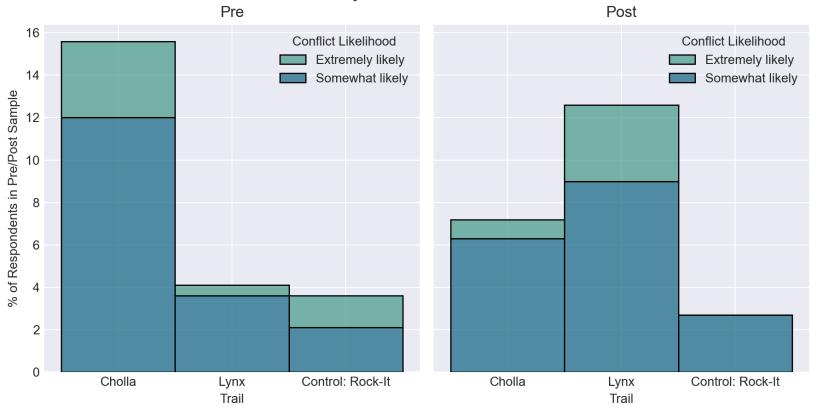
Management	N	Treatment		Control		Overall Mean	
		Pre	Post	Pre	Post	Pre	Post
Restricting activity types on some trails creates safer conditions for everyone.	975	3.56	4.04**	3.83	4.01	3.64	4.03
Restricting activity types on some trails reduces conflict.	950	3.50	3.95**	3.60	3.94	3.52	3.95*
Designating the direction of trail use creates safer conditions for everyone.	959	3.74	4.20**	3.97	4.13	3.81	4.18
Designating the direction of trail use reduces conflict.	948	3.57	4.08**	3.81	3.85	3.64	4.02
Overall, the new trail regulations (i.e. activity type/direction of use) have increased the quality of my experience.	959	3.52	3.80**	3.74	3.82	3.58	3.81
Overall, the new trail regulations (i.e. activity type/direction of use) create a better experience for all visitors.	951	3.64	4.04**	3.89	3.99	3.72	4.03

Visitor Reported Conflict Aliso and Wood Canyons



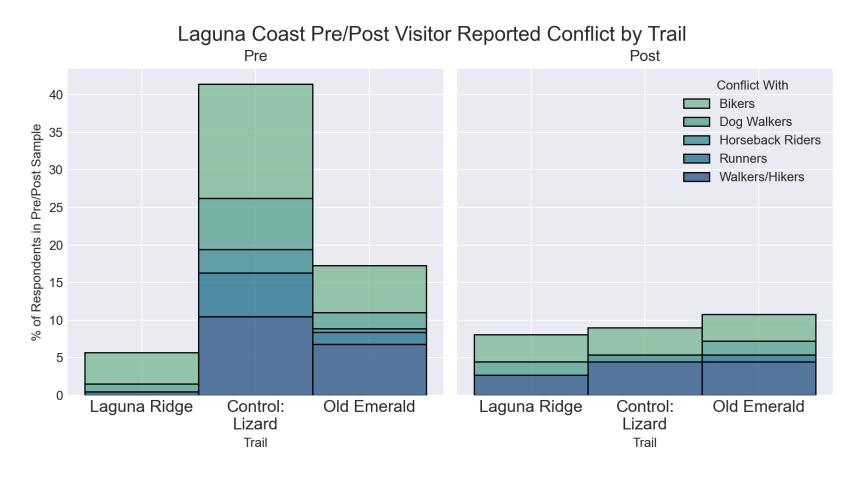
Visitor Reported Conflict Aliso and Wood Canyons





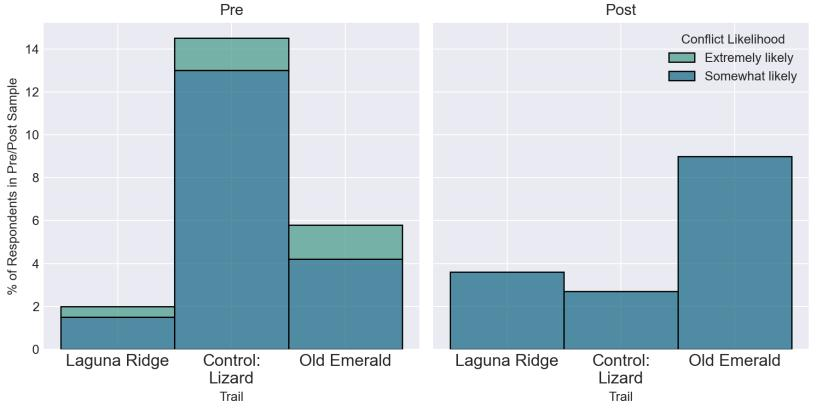
Trail	Conflict Likelihood Mean			
	Pre	Post		
Cholla	2.78	2.58		
Lynx	2.42	2.97		
Rock-it	2.48	2.53		

Visitor Reported Conflict Laguna Coast



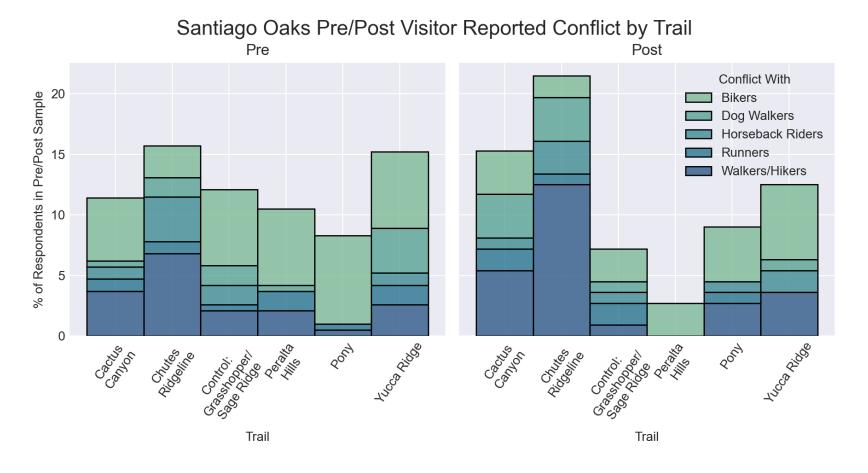
Visitor Reported Conflict Laguna Coast



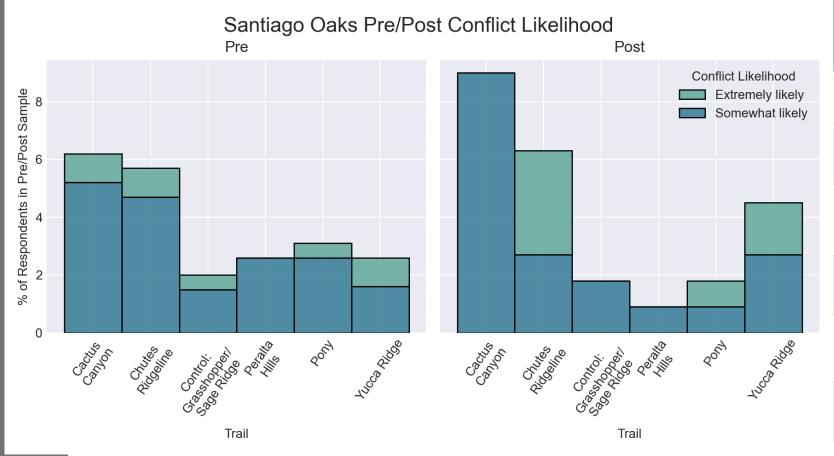


Trail	Conflict Likelihood Mean			
	Pre	Post		
Laguna Ridge	2.36	3.12		
Old Emerald	2.91	3.58		
Lizard	2.77	2.40		

Visitor Reported Conflict Santiago Oaks

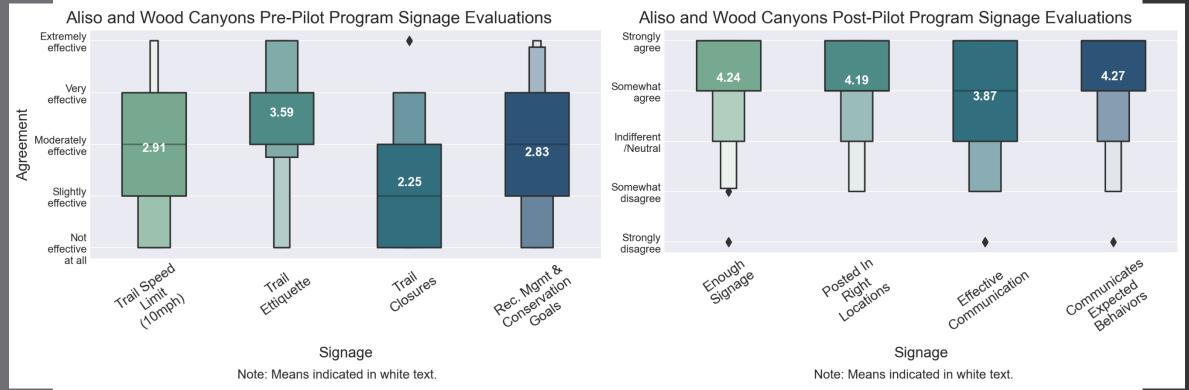


Visitor Reported Conflict Santiago Oaks

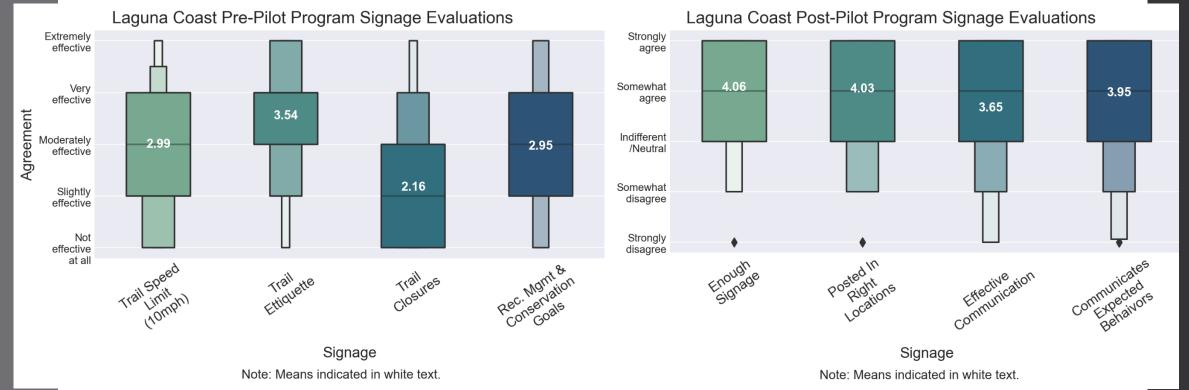


Trail	Conflict Likelihood Mean			
	Pre	Post		
Cactus	3.32	3.47		
Chutes	2.48	2.74		
Grasshopper/ Sage Ridge	2.39	2.50		
Peralta	2.28	2.67		
Pony	2.87	2.83		
Yucca*	1.97	2.79		

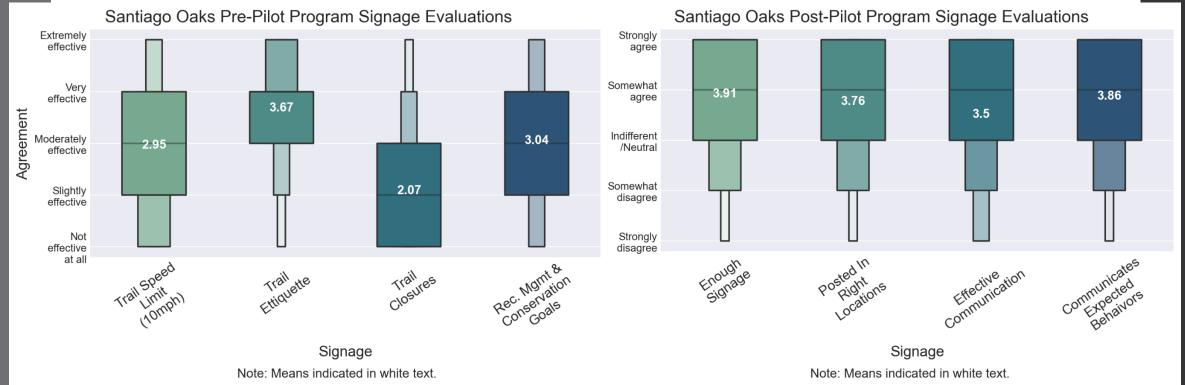
Signage Effectiveness Aliso and Wood Canyons



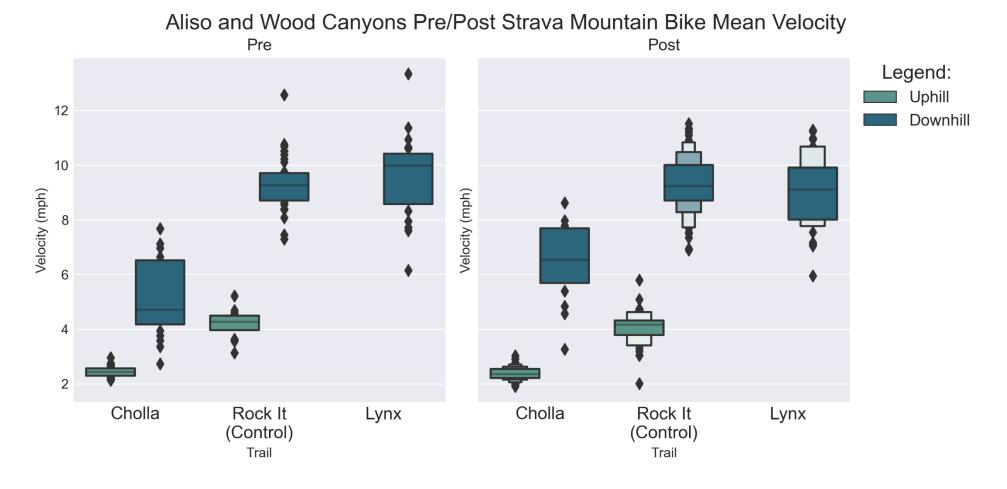
Signage Effectiveness Laguna Coast



Signage Effectiveness Santiago Oaks

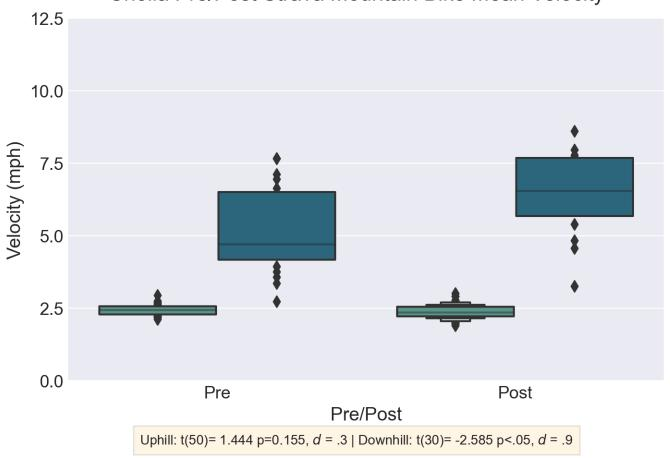


Strava Metro MTB Speed Aliso and Wood Canyons



Strava Metro MTB Speed Aliso and Wood Canyons: Cholla

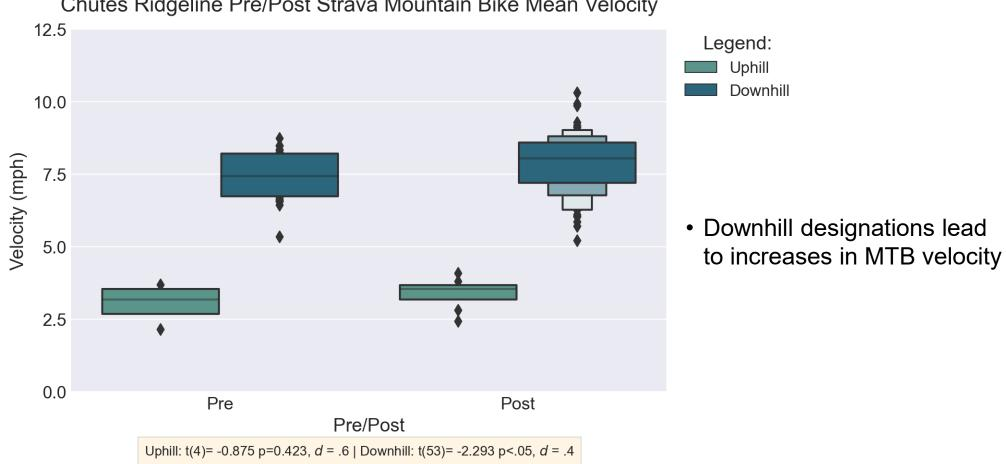
Cholla Pre/Post Strava Mountain Bike Mean Velocity



- Legend:
 Uphill
 Downhill
- Despite uphill MTB designation, increase in MTB downhill velocity
- Important to understand existing patterns of spatial behavior when creating new trail management

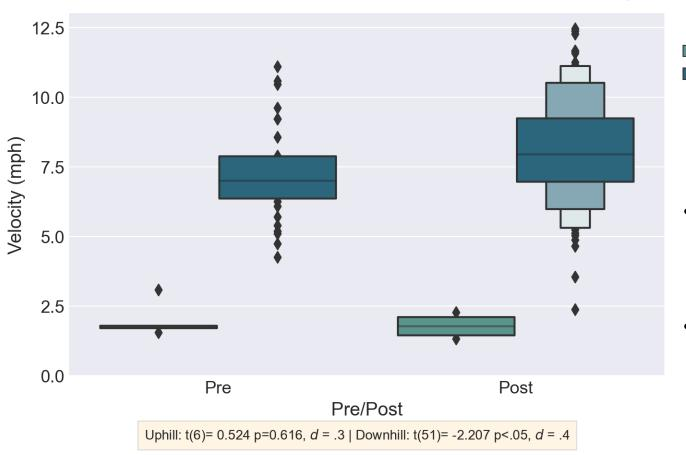
Strava Metro MTB Speed Santiago Oaks: Chutes Ridgeline

Chutes Ridgeline Pre/Post Strava Mountain Bike Mean Velocity



Strava Metro MTB Speed Santiago Oaks: Grasshopper

Grasshopper Pre/Post Strava Mountain Bike Mean Velocity



 New trail management on some trails can introduce new dynamics on other trails

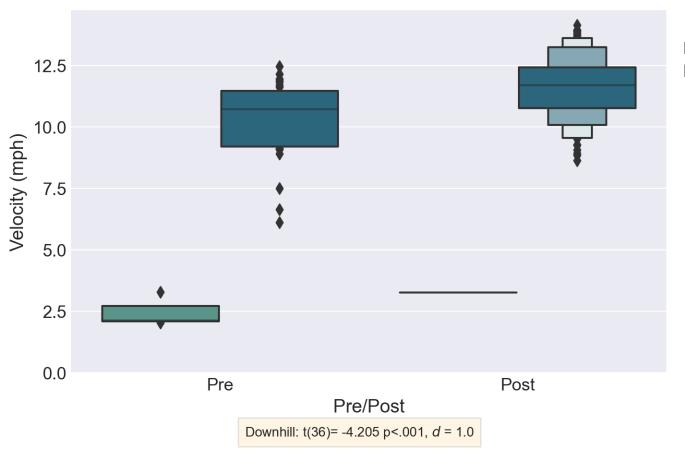
Legend:

Uphill Downhill

Trails are not independent

Strava Metro MTB Speed Santiago Oaks: Yucca Ridge

Yucca Ridge Pre/Post Strava Mountain Bike Mean Velocity



Downhill designations result in increased velocities

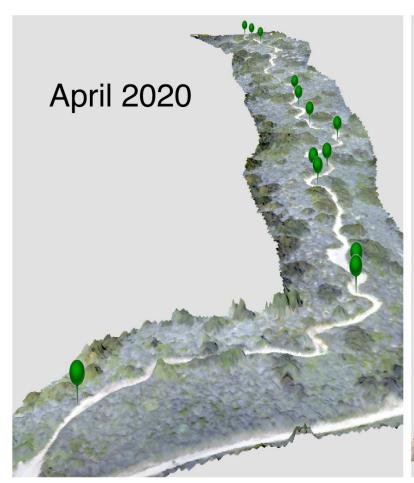
Legend:

Uphill

Downhill

 Additional considerations should be made before designating multi-use trails downhill only

Drone Trail Impact Assessment: Cholla (Aliso and Wood Canyons)





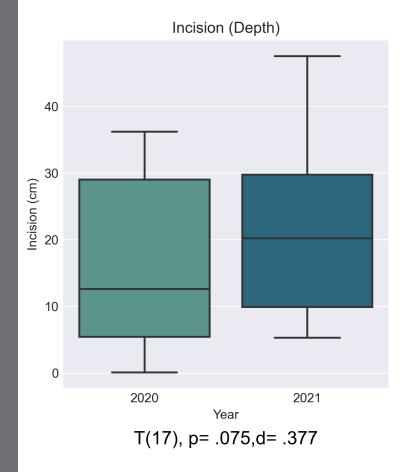
<u>Indicators of Trail Degradation:</u>

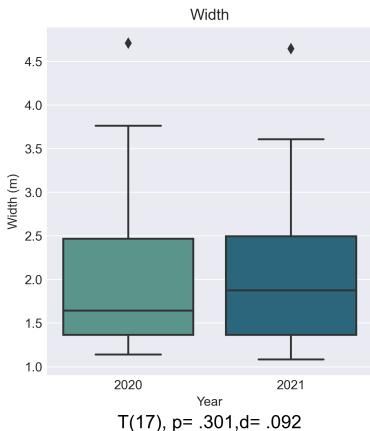
- Total area of exposed soil/ trampled vegetation
- Trail width
- Trail Incision
- Presence of muddy sections
- Presence of informal (visitor created trails)
- Presence of abandoned trail sections
- Small footprint features (informal trial features, garbage, etc.)

Indicators like incision, width are important for managing both ecological and social conditions of trails

Trail Disturbance Indicators:

Cholla Incision & Width: 2020 vs. 2021





- Monitoring ecological change as a result of new trail management.
- 2020-2021 trends suggest increased erosion and vegetation loss.
- "Shifting baselines" for trail management

Summary

- High degree of visitor support for Trails Pilot Program (TPP)
- Trend towards reduced visitor conflicts
- "Spillover" effects on Control trails
- Behavioral responses from TPP direction designations
- Ongoing trail ecological assessments to understand biophysical effects of TPP

Thank You!

Questions?