

2022 TRAIL PROJECT UPDATES OC Parks Trails Subcommittee Meeting– February 23, 2021





- Santa Ana River Trail Bridge Repairs
- Aliso Creek Bikeway Drainage Repairs and Slope Stabilization
- Peters Canyon Trail Segment Addition
- Santiago Oaks Regional Park Windes and Pacifica Trail Reroutes



Santa Ana River Trail Bridge Repairs

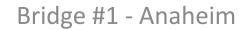
- The project includes bridge deck and railing replacement at three pedestrian bridges over the Santa Ana River in Anaheim, Santa Ana, and Huntington Beach
- Plans have been approved and construction is projected to commence in Spring 2022
- One bridge repair will occur at a time
- OC Public Works will provide construction administration services



OC Parks Trails Subcommittee Meeting–February 23, 2021

Santa Ana River Trail Bridge Repairs







Bridge #3 – Huntington Beach



2022 TRAIL PROJECT UPDATES

OC Parks Trails Subcommittee Meeting– February 23, 2021

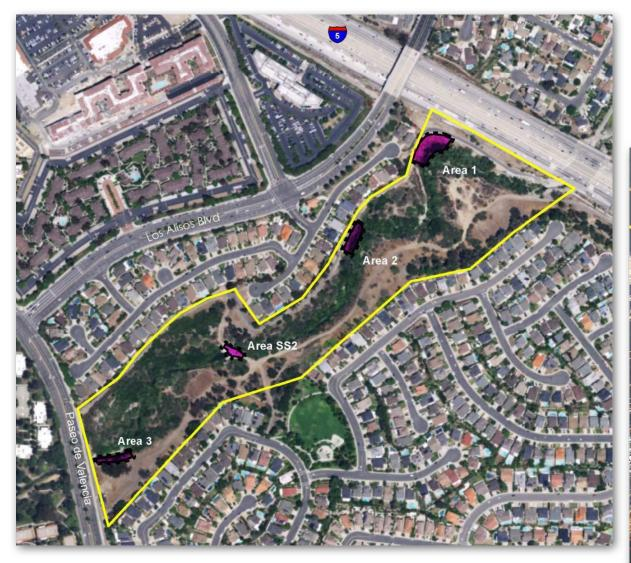
Aliso Creek Bikeway Drain Repair & Slope Stabilization

- The project is located at the Aliso Creek Bikeway in Laguna Hills, near Los Alisos Blvd between the I-5 overpass and Paseo de Valencia
- The project includes replacing two 60" corrugated metal culverts blown out by storm damage and stabilizing three segments of eroded banks with rip rap
- The final regulatory agency permit was approved in Fall 2021
- Construction is slated to begin mid-2023 when the I-5 widening construction in the area is near completion
- OC Public Works will provide construction administration services with oversight from OC Parks



OC Parks Trails Subcommittee Meeting– February 23, 2021

Aliso Creek Bikeway Drain Repair & Slope Stabilization



Slope stabilization areas



Existing corrugated metal pipe culverts



OC Parks Trails Subcommittee Meeting– February 23, 2021


Peters Canyon Regional Trail Segment

- The project is located adjacent to Jamboree Rd, between Walnut Ave and Edinger Ave
- The project includes establishing a connecting link within a greater regional trail system
- OC Parks is working with the California Public Utilities
 Commission to procure a recreational traffic passage authorization under the railway overcrossing at this location
- The trail segment is expected to open in Fall 2022 once the recreational passage authorization is secured
- The project is supported by the City of Irvine, OC Parks, and the OC Flood Control District



OC Parks Trails Subcommittee Meeting– February 23, 2021

Peters Canyon Regional Trail Segment



Affected trail segment at railroad crossing



OC Parks Trails Subcommittee Meeting– February 23, 2021

Peters Canyon Regional Trail Segment



Metrolink railroad undercrossing



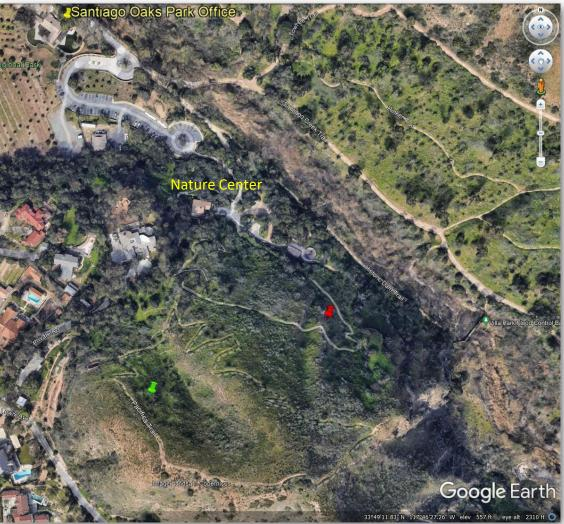
Gate at closed segment



OC Parks Trails Subcommittee Meeting– February 23, 2021

Santiago Oaks Windes and Pacifica Trail Reroutes

- The hiker-only Windes and Pacifica Trails wind through oaks, coastal sage scrub, and grassland on a knoll just south of the steps of the Santiago Oaks Nature Center
- The project included rerouting steep sections of both trails to achieve sustainable access, reduce erosion, and minimize impacts to habitat
- The new trail reroutes recently opened to the public on February 11, 2022








Santiago Oaks Windes and Pacifica Trail Reroutes



Old trail segment ready for habitat restoration



New trail segment with sustainable gradient and outslope



OC Parks Trails Subcommittee Meeting– February 23, 2021

Thank you

2022 TRAIL PROJECT UPDATES OC Parks Trails Subcommittee Meeting— February 23, 2021



