





AGENDA

- Introductions
- Project Background
- Mile Square Regional Park Design
- Draft Environmental Impact Report
- Submitting Feedback and Comments
- Next Steps





INTRODUCTIONS







Jim Borer

ARBORIST





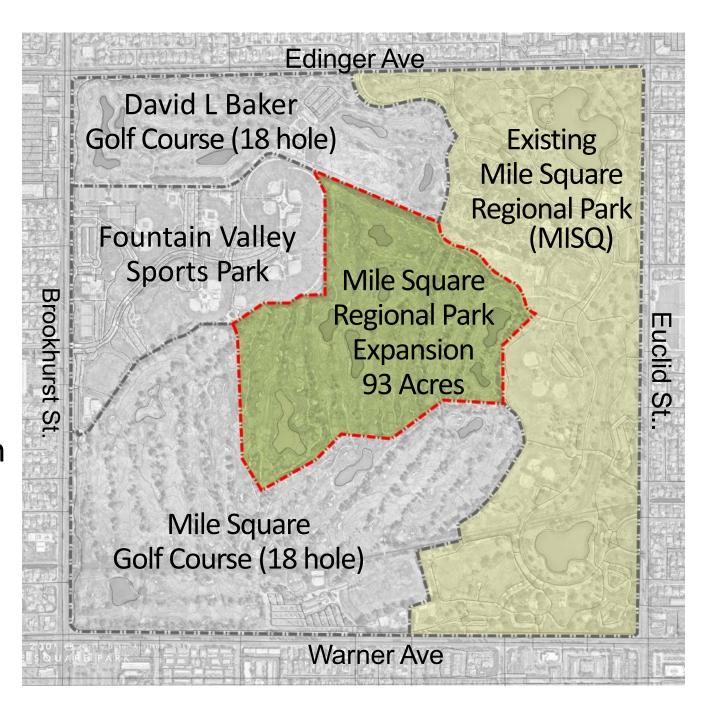




PROJECT BACKGROUND

Completed Milestones

- Research and Analysis (2018)
- Public Workshop and Outreach
 Events (Jan Aug 2019)
 - → Created two alternatives
- Public Open House (Aug 2019)
 - → Selected draft final design
- Initiate CEQA EIR Process
 - → Public Scoping Meeting (Sept 2020)







PUBLIC ENGAGEMENT

Workshops, Open House, Tabling, Surveys, Emails

- Public feedback
 - 5 events
 - collected 1,621 surveys
- Top choices for new amenities:
 - Walking Paths
 - Nature/Garden Areas
 - Picnic Areas
 - Lakes













Conceptual Master Plan

Legend

- 1) The Great Meadow
- 2 Multiuse Playfield
- 3 Civic Garden and Plaza
- 4 Adventure Play Area
- 5 Nature Camp
- 6 100 ft. Min. Tree Buffer
- (7) Botanic Garden Pavilion
- (8) Botanical Garden
- (9) Grand Promenade
- (10) Perimeter Trail
- (1) Restrooms
- (12) Modified Pond
- (13) Visitor Center
- (14) Parking
- (15) Maintenance Yard







Great Meadow and Amphitheater

Potential Activities:

- Great Meadow
 - Large Concerts, Summer Concerts or Events
 Car or Dog Show
 Drone Flying
 Model Airplane Flying
 Lawn Games
- Amphitheater
 - Smaller Concerts/Educational/Community Events Graduation/Public Ceremonies

 - Corporate Events













Grand Promenade

Potential Activities:

- Grand Promenade
 - Historical Elements/Plaques to Commemorate The History of Mile Square Park
 Farmers Markets
 Charity Walk/Events

















Civic Plaza and **Visitor Center**

Potential Activities:

- Civic Plaza
 - Farmers Market
 - Graduation/Other Ceremonies
 - Food Trucks
 - Outdoor Dining

 - Shade PavilionFestivals and Expos
- Visitor Center
 - Restrooms
 - Park Information
 - Educational Exhibits
 - Seating













Botanic Garden and Adventure Play and Nature Camp

Potential Activities:

- Botanical Garden

 - Garden Tours
 Educational Planting Workshops
 Native Planting Events
 Monarch Butterfly Event
 Lookout Knoll at Center of Park
- Adventure Play and Nature Camp

 - Summer Camp
 Walking Trails Through Nature Areas
 Marsh/Lake Education Area
 Picnic Areas

 - Playground with Opportunities for Creative Exploration and Connection to Nature
 - Group Campground

















Existing Regional Park Master Plan Legend

- 1 Proposed Egress Modifications
- 2 Enhanced Entry at North Gate
- Proposed Entry at Heil and Euclid
- (4) Enhanced Pedestrian Access
- 5 Enhanced Drainage Channel
- 6 Enhanced Perimeter Edge and Existing Trees
- (7) Maintenance Storage














Creek Channel







New Park Entry and New Ranger Station







CIRCULATION

Vehicular Circulation and Parking

Primary Vehicular

Secondary Vehicular

Vehicular Exit Only

Vehicular and Pedestrian Entry/Exit

Enhanced Vehicular and Pedestrian Entry/Exit

> Proposed Vehicular and Pedestrian Entry/Exit - Heil Ave. and Euclid St.

Existing Parking

Proposed Parking Lots

Proposed Roadside Parking

Proposed Overflow Parking

Parking Counts

Summary

On-Site - Proposed Parking Area Parking Lots......610 Roadside......65 Overflow......1,000

Total On-Site - Proposed......1,675

Total On-Site Existing......1,246 Total Parking......2,728 Lot # Quantity

Proposed Lots

176
98
50
24
56
191
15

Proposed Roadsid		
	Zone	Quantity
	Α	20
	В	45









Other Improvements

- reforestation
- signage and wayfinding

- improved walking paths
- storage







PURPOSE OF CEQA

The primary purposes of the California Environmental Quality Act (CEQA) are to:

- Disclose potential environmental effects.
- Identify how to avoid or reduce impacts.
- Prevent environmental damage through mitigation or alternatives
- Foster interagency coordination in review of projects.
- Enhance public participation.



ENVIRONMENTAL IMPACT REPORT (EIR)

Environmental Issues Addressed in the EIR

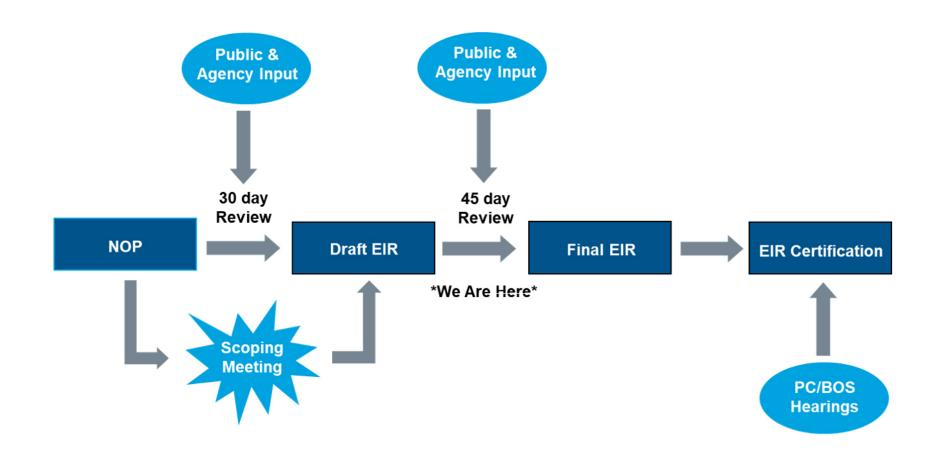
- Aesthetics
- Air Quality
- Biological Resources
- Cultural Resources
- Energy
- Geology, Soils, & Paleontological Resources
- Greenhouse Gas Emissions
- Hazards & Hazardous
 Materials
- Hydrology & Water Quality

- Land Use & Planning
- Noise & Vibration
- Public Services
- Recreation
- Transportation
- Tribal Cultural Resources
- Utilities & Service Systems
- Wildfire
- Cumulative Impacts
- Alternatives Analysis





CEQA ENVIRONMENTAL REVIEW PROCESS







PUBLIC FEEDBACK AND COMMENTS

How to submit comments:

Option 1 - Email: milesquareexpansion@ocparks.com

Option 2 - Submit Comment Letter:

OC Parks/Planning & Design Division 13042 Old Myford Road Irvine, CA 92602

Option 3 - Voicemail: (714) 973-6865 or 866-OCPARKS

COMMENT PERIOD CLOSES – May 24, 2021





NEXT STEPS

- Preparation of Response to Comments and the Final EIR.
- Consideration of the Master Plan and EIR through public hearings before the OC Parks Commission & Board of Supervisors



THANK YOU

We look forward to your feedback.

https://www.ocparks.com/parks/mile/expansion



